# Cass County, ND | Farmland for Rent

All proposals must be received no later than 5:00PM on Friday, January 29, 2021 at Steffes Group, 2000 Main Ave. E., West Fargo, ND 58078

# request for PROPOSAL

Due by Friday, January 29, 2021



DIRECTIONS TO LAND: T1: from exit 85 Gardner, west 3-1/2 miles on Hwy. 26, south 4 miles on Co. Rd. 11, east 1 mile on 22nd St. SE; T2: directly south of Gardner

Cass County, ND - GARDNER TOWNSHIP

Tract 1 Total Acres: 158.44± FSA Cropland Acres • Tract 2 Total Acres: 99.6± FSA Cropland Acres

Steffes Group, Inc. | 2000 Main Avenue East, West Fargo, ND 58078

SteffesGroup.com

Allen Barker is seeking proposals to enter into a Tenant/Landlord relationship for the following described farmland located near Gardner. ND.

## **Cass County - GARDNER TOWNSHIP**

**TRACT 1:** NW1/4 Section 28-142-50 • 158.44± FSA Cropland Acres

**TRACT 2:** Part of SE1/4 LESS R/W E of TRACK & LESS FOLL TRACTS & SE1/4 LESS R/W W of TR LESS DESC PC E of TR Section 2-142-50 • 99.6± FSA Cropland Acres

**DIRECTIONS TO LAND:** T1: from exit 85 Gardner, west 3-1/2 miles on Hwy. 26, south 4 miles on Co. Rd. 11, east 1 mile on 22nd St. SE; T2: directly south of Gardner

Length of Agreement: 2021, 2022, 2023 Crop Years (3 years)

Proposals must be received by 5:00PM on Friday, January 29, 2021

**RENTAL PAYMENTS:** Due upon signing rental agreement for the 2021 crop year and March 1st of 2022 & 2023

#### **TERMS & REQUIREMENTS:**

- Proposal should be submitted based on a whole dollar basis
- Tract 1 & Tract 2 will be on separate contracts. Submit proposals accordingly, and if both are desired state this in proposal.
- All proposals must be received by 5:00PM Friday, January 29, 2021
- Notification and award of the farm will be given once evaluations have been completed on or before 5:00PM, Wednesday, February 3, 2021.

- Contract signing will take place at the Steffes Group office in West Fargo, on or before Friday, February 5, 2021. Contract year 2021 due at signing.
- There will be no oral bidding/raise opportunity. Interested parties should submit their highest and best bid.

#### **CONSIDERATIONS:**

- While price is a significant factor, it will not be the only criteria to award the final rental agreement.
- Stewardship of the land, excellent farming practices, quality equipment, capacity and resources will all be factors.
- Interested parties should present a proposal in a professional manner

- that proves and demonstrates these abilities. The proposal might include timelines of farm histories, inventories of equipment available, projected crop rotations, letters of recommendations from other landlords/vendors or lenders.
- Demonstration or proof of financial stability/position will also be considered.
- All positive criteria will be evaluated so any pertinent data, pictures, history and qualifications will be helpful.
- The proposals must be in the form of a written document. An oral presentation will not be considered.

For details please contact Rodney Steffes at Steffes Group, 701.237.9173.

All proposals must be received no later than 5:00PM on Friday, January 29, 2021.

# **Deliver or Mail to:**

Steffes Group, Inc. 2000 Main Avenue East West Fargo, ND 58078

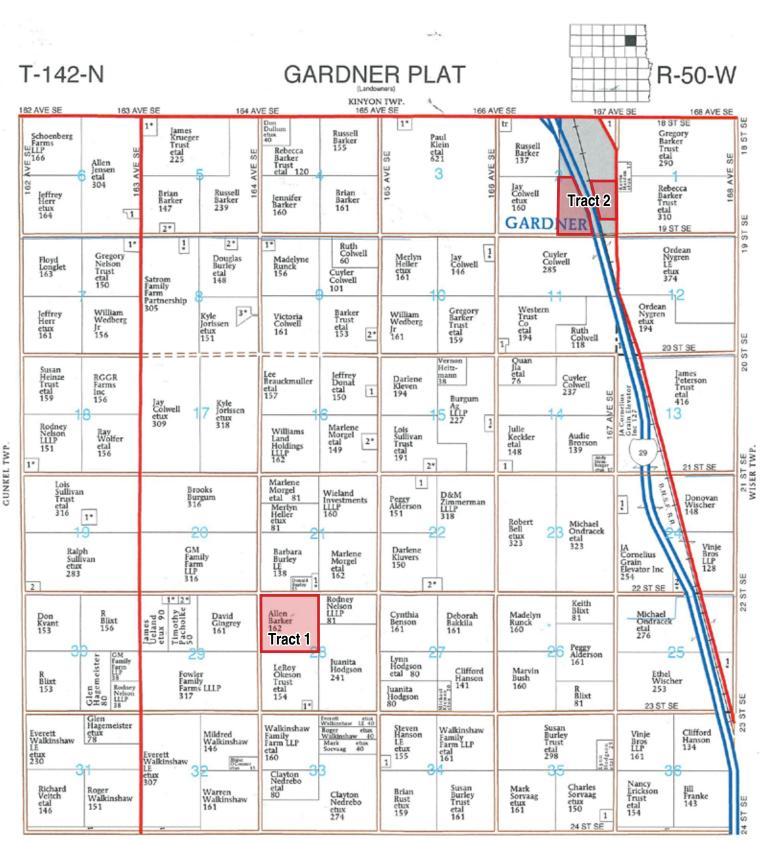
### **OR Email:**

 $Rodney. Steffes @\,Steffes Group.com\\$ 







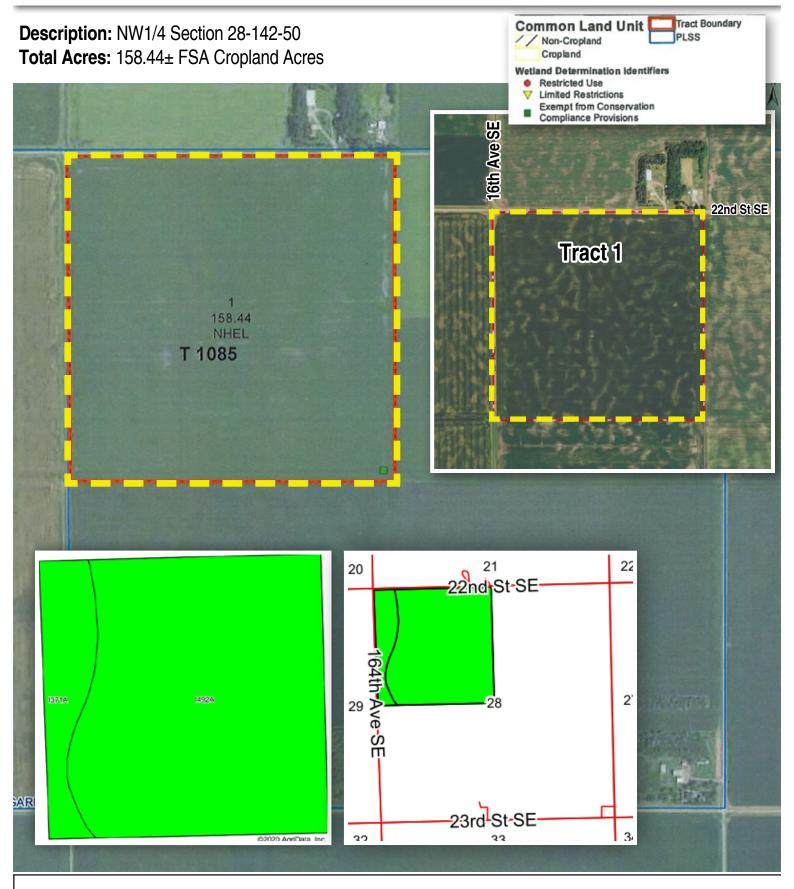


BERLIN TWP.







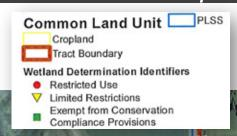


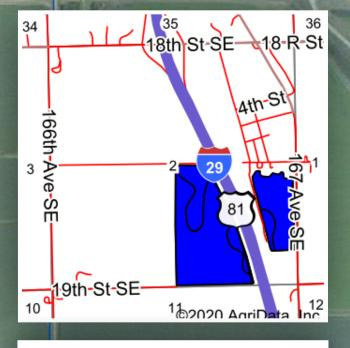
| Code  | Soil Description  | Acres  | Percent of field | PI Legend | Non-Irr Class *c | Productivity Index |     |
|-------|---|--------|------------------|-----------|------------------|--------------------|-----|
| 1492A | Bearden-Lindaas silty clay loams, 0 to 2 percent slopes | 135.44 | 85.5%            |           | llw              |                    | 92  |
| I371A | Bearden-Kindred silty clay loams, 0 to 2 percent slopes | 23.00  | 14.5%            |           | lle              |                    | 91  |
|       | Weighted Average  |        |                  |           |                  |                    | 1.9 |

**Description:** Part of SE1/4 LESS R/W E of TRACK & LESS FOLL TRACTS & SE1/4 LESS R/W W of TR LESS DESC PC E of TR Section 2-142-50

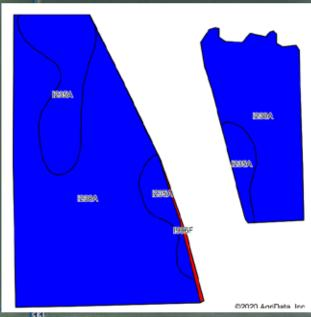
Total Acres: 99.6± FSA Cropland Acres

34 35 KINYON KINYON









|      | 73.52<br>NHEL | 1 00 00 00 00 00 00 00 00 00 00 00 00 00 | 1       |
|------|---------------|--|---------|
|      |               | T 1086                                   |         |
|      | 1//           | 1<br>26.08<br>NHEL                       |         |
|      | T 1086        | N i                                      |         |
|      |               |  |         |
| 1000 |               |  |         |
|      |               | 2<br>GARDNER                             |         |
|      |               | 11/                                      | Ce term |

| Code             | Soil Description   | Acres | Percent of field | PI Legend | Non-Irr Class *c | Productivity Index |
|------------------|--|-------|------------------|-----------|------------------|--------------------|
| 1238A            | Fargo-Hegne silty clays, 0 to 1 percent slopes                       | 79.46 | 79.8%            |           | llw              | 84                 |
| 1235A            | Fargo silty clay, depressional, 0 to 1 percent slopes                | 19.40 | 19.5%            |           | IIIw             | 86                 |
| 1906F            | Orthents-Aquents-Urban Land, highway complex, 0 to 35 percent slopes | 0.74  | 0.7%             |           | IVe              | 32                 |
| Weighted Average |  |       |                  |           |                  | 84                 |

GARDNER

Tract Number: 1085

Description 102/ NW 28-142-50

FSA Physical Location:

ANSI Physical Location: Cass, ND

**BIA Range Unit Number:** 

HEL Status: NHEL: no agricultural commodity planted on undetermined fields

Cass, ND

Wetland Status:

Tract does not contain a wetland

WL Violations: None

| Farmland              | Cropland              | DCP<br>Cropland        | WBP               | WRP/EWP | CRP<br>Cropland | GRP |
|-----------------------|-----------------------|------------------------|-------------------|---------|-----------------|-----|
| 158.44                | 158.44                | 158.44                 | 0.0               | 0.0     | 0.0             | 0.0 |
| State<br>Conservation | Other<br>Conservation | Effective DCP Cropland | Double<br>Cropped | MPL/FWP | Native<br>Sod   |     |
| 0.0                   | 0.0                   | 158.44                 | 0.0               | 0.0     | 0.0             |     |

| Crop     | Base<br>Acreage | PLC<br>Yield | CCC-505<br>CRP Reduction |
|----------|-----------------|--------------|--------------------------|
| WHEAT    | 62.03           | 48           | 0.0                      |
| SOYBEANS | 95.33           | 27           | 0.0                      |

157.36

Total Base Acres:

Owners: BARKER, ALLEN ROBERT

Sand Sand

**FARM: 9659** 

**North Dakota** 

U.S. Department of Agriculture

Prepared: 2/25/20 10:52 AM

Cass

Farm Service Agency

Crop Year: 2017

Report ID: FSA-156EZ

**Abbreviated 156 Farm Record** 

Page: 2 of 5

DISCLAIMER: This is data extracted from the web farm database. Because of potential messaging failures in MIDAS, this data is not guaranteed to be an accurate and complete representation of data contained in the MIDAS system, which is the system of record for Farm Records.

Other Producers: None

Tract Number: 1086

Description 61/ SE 2-142-50

FSA Physical Location: Cass, ND

**BIA Range Unit Number:** 

HEL Status: NHEL: no agricultural commodity planted on undetermined fields

Wetland Status: Tract do

WL Violations:

Tract does not contain a wetland

DCP **CRP** Farmland WBP Cropland Cropland WRP/EWP **GRP** Cropland 99.6 99.6 99.6 0.0 0.0 0.0 0.0 State Other **Effective Double** Native Conservation Conservation MPL/FWP **DCP Cropland** Cropped Sod 0.0 0.0 99.6 0.0 0.0 0.0

| Crop     | Base<br>Acreage | CTAP Tran<br>Yield | PLC<br>Yield | CCC-505<br>CRP Reduction |
|----------|-----------------|--------------------|--------------|--------------------------|
| WHEAT    | 38.99           |                    | 48           | 0.0                      |
| SOYBEANS | 59.92           |                    | 27           | 0.0                      |

Total Base Acres: 98.91

Owners: BARKER, ALLEN ROBERT

Other Producers: None









